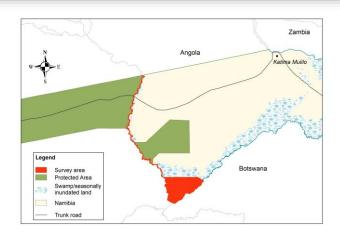
Wildlife censuses of the Kwando – Nkasa Rupara wetlands

The aerial survey includes the Kwando River from the Angola border to the Botswana border. This represents a 730 square kilometer area covering a 110 km length of the Kwando River and the wetlands of Nkasa Rupara National Park.

The area is surveyed during north-east wetland counts by fixed-wing aerial surveys and helicopter surveys.

Helicopter surveys use two observers, one data recorder and a pilot. Transects 400m apart are flown at 90km/h, with back doors open for optimal visibility. The helicopter is circled especially for groups of buffalo, lechwe and hippo, to obtain a better count. Some bigger groups are photographed for verification of group size.

Fixed-wing aeroplane surveys use standard aerial survey methodology. All counts follow the same flight path and give a 100% sampling coverage of the area.



Total numbers of animals recorded:

2014

957

921

1,043

2,330

4,008

263

128

335

Helicopter surveys

Common Impala

Hippopotamus

Red Lechwe

Reedbuck

Waterbuck

Crocodile

Ostrich

Total

Species

Elephant

Buffalo

* Fixed-wing surveys

2007

2,942

2009

2004

1,297

214

13

868

269

44

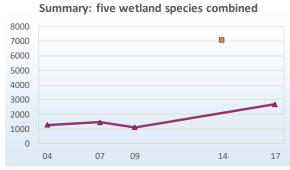
77

138

** Total **Population** 2017 estimate 6,045 2,035 2,330 4,008

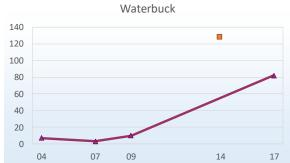
* For 2017, the helicopter ratio was used to adjust fixed-wing lechwe and impala numbers

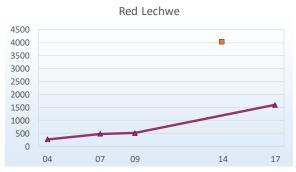
3,924

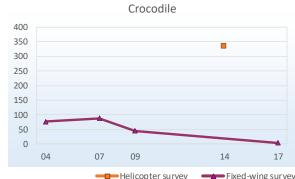
























^{**} The best available recent population estimate derived from multiple sources